

### SECURING PASTORAL LIVESTOCK MOBILITY AND LIVELIHOODS

LESSONS FROM IGAD INITIATIVES, PROTOCOL ON TRANSHUMANCE AND MAPPING OF TRANSHUMANCE CORRIDORS & RESOURCES



#### **OVERVIEW OF PRESENTATION**

- 1. Overview of IGAD Region IGAD Countries
- 2. The State of Livestock in IGAD region
- 3. Hazards & Challenges Posed by CC to Pastoralists
- 4. Initiatives by IGAD towards Securing Pastoral Livelihoods
- 5. IGAD Protocol on Transhumance
- 6. Transhumance Mapping Process



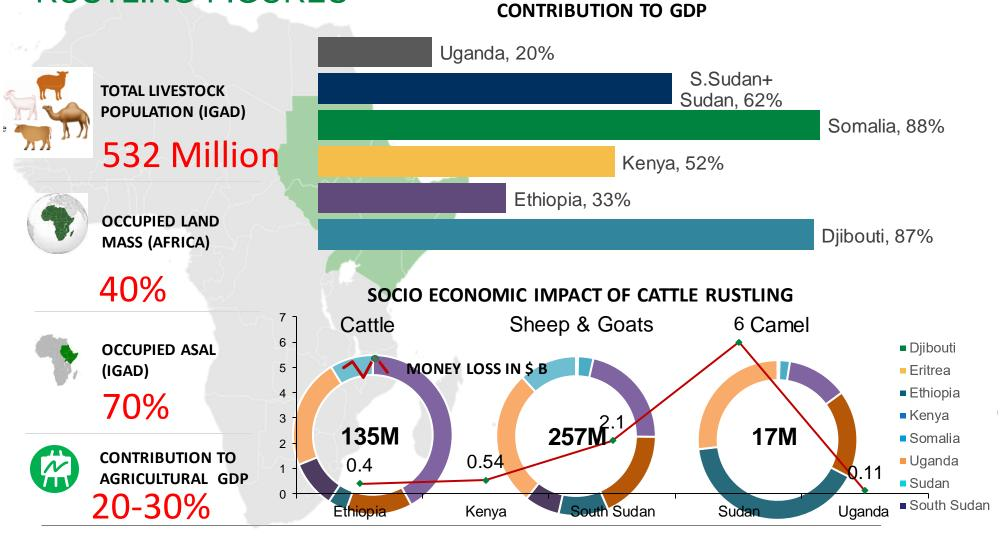
# **IGAD COUNTRIES**

- Inter-governmental Authority on Development (IGAD) is a regional economic community comprising of eight (8) member states: Djibouti, Eritrea, Ethiopia, Kenya, Somalia, South Sudan, Sudan and Uganda;
- Intergovernmental Authority on Drought and Dvt (IGADD) was founded in 1986 and later superseded by Intergovernmental Authority on Dvt (IGAD) in 1996






# LIVESTOCK POPULATION STATUS AND CATTLE RUSTLING FIGURES

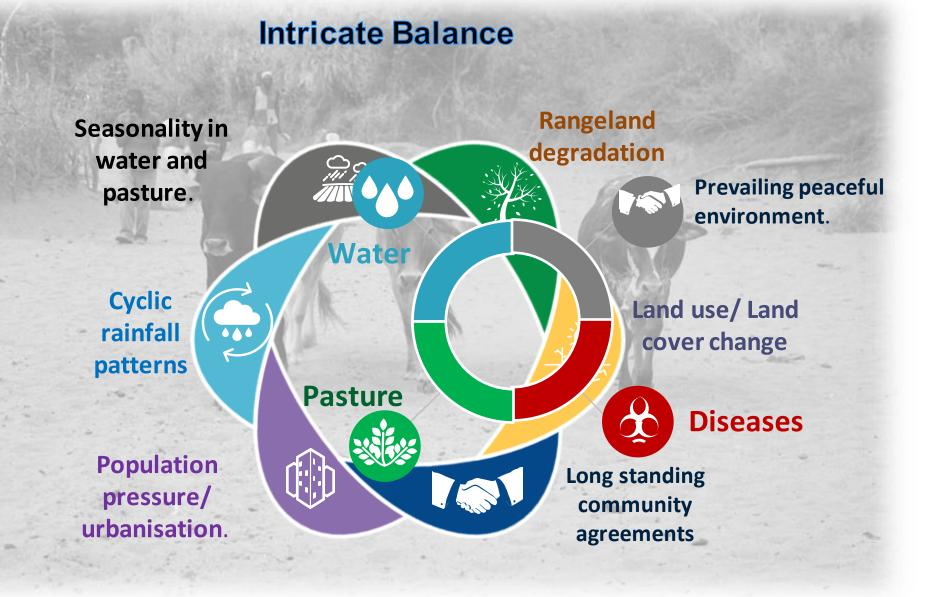


# Hazards & Challenges Posed by CC to Pastoralists





#### INTRICATE BALANCE ON CROSS BORDER ENVIRONMENT



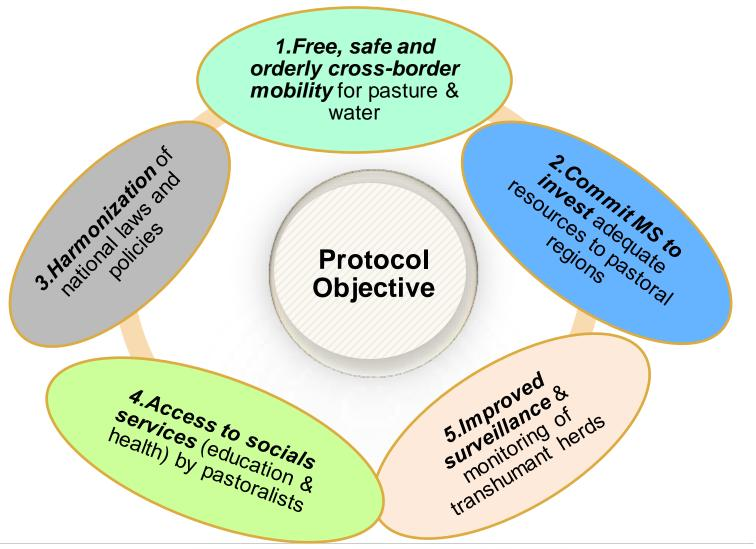
#### IGAD RESPONSES / INITIATIVES TO PASTORAL LIVELIHOODS

- Establishment of IGAD Centre for pastoral areas and livestock development (ICPALD) by the 45th Ordinary Session of the IGAD Council of Ministers in 2012
- Pastoral Early Warning Systems and Early response through GHACOF – integration of climate forecast implications on pastoral livelihoods into regional advisories, recommendations and planning
- Enhanced policy environment
  - Bilateral & multilateral cross border animal health MOUs in the region
  - IGAD Protocol on Transhumance

Used various
tools and
strategies for
early warning
and prioritization
of interventions



# **IGAD PROTOCOL ON TRANSHUMANCE**(1)





# IGAD PROTOCOL ON TRANSHUMANCE(2)

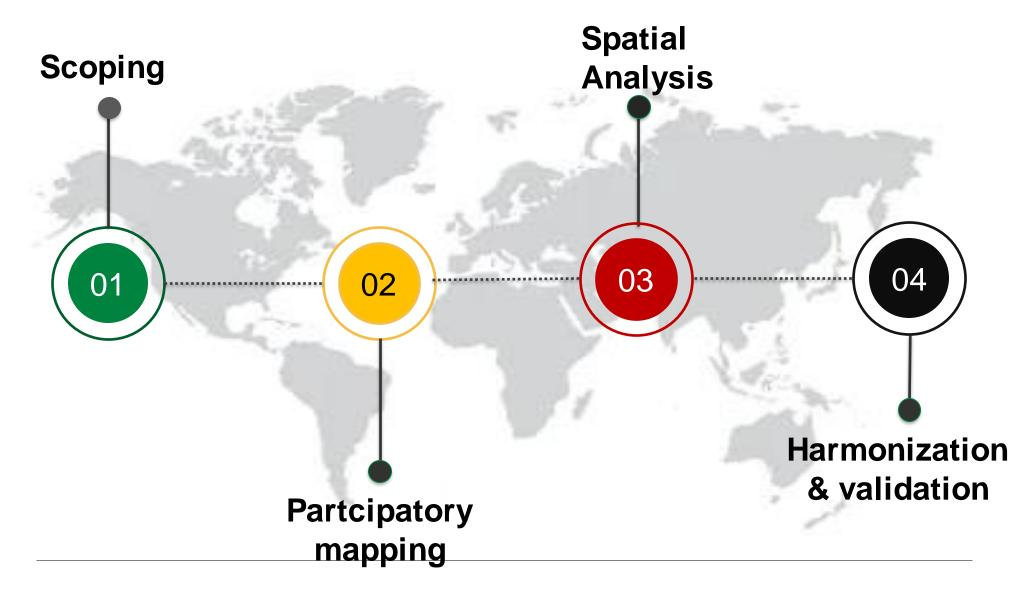
- Protocol and ITC Endorsed by IGAD
   Committee of Ambassadors in February
   2020
- Roadmap for Implementing the TP Adopted by Sectoral Ministers in November 2020
- Protocol adopted by the 72<sup>nd</sup> Extraordinary Session of Council of IGAD Ministers of FA in June 2021
- Protocol now being signed and ratified Member States
- Mapping of transhumance corridors in IGAD Clusters







## TRANSHUMANCE MAPPING PROCESS



# **Participatory Mapping Process**

# Scoping

# **Spatial Analysis**



Karamajong, Turkana, Dasenech, Gnangatom, Hamer, Burji, Garii, Borana, Gabra & Rendile, Oromia, Somali















VSF G/B, NDMA, SND, FAO, Mercy Corp, GIZ, KDF, UNDP



220 Stakeholders engaged

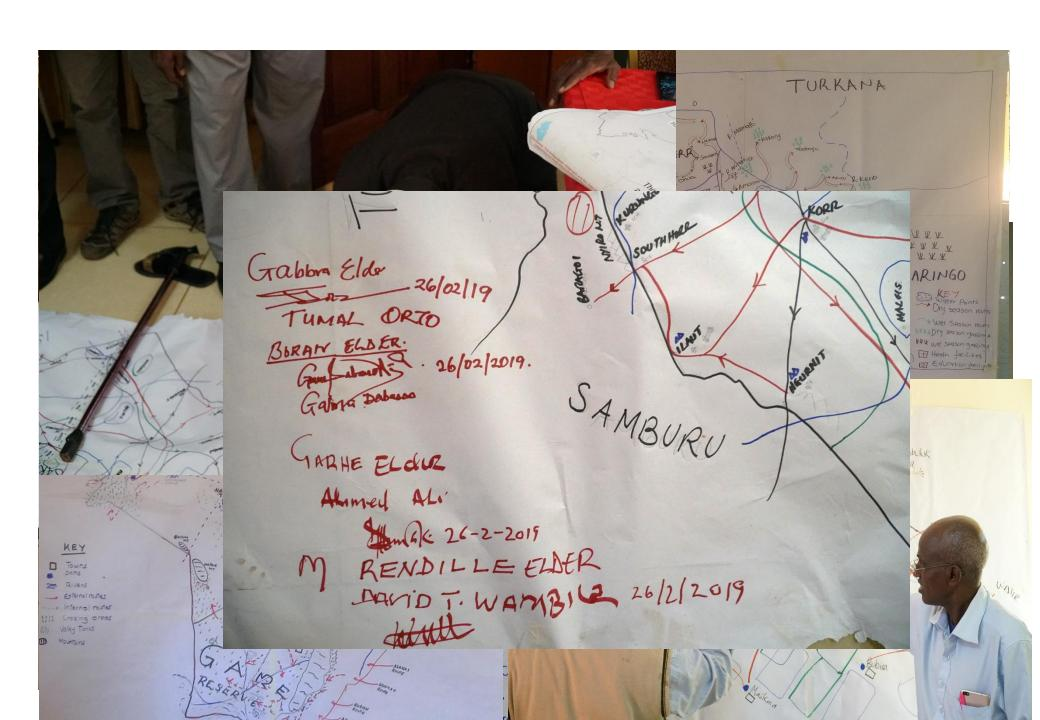
- Transhumance routes Embarkment/resting
- areas/exit and entry points.
  - Watering areas Seasonal Grazing
  - areas
  - Conflict hotspots
  - Resource management plans
- Conflict management

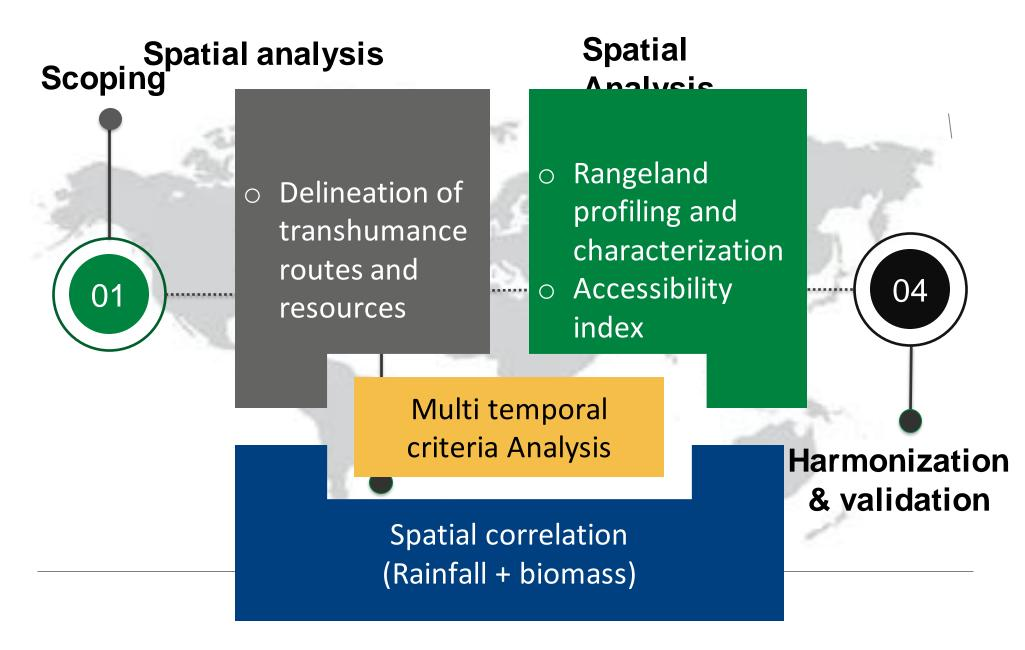


IGAD









# Harmonization & validation Spatial Scoping Analysis



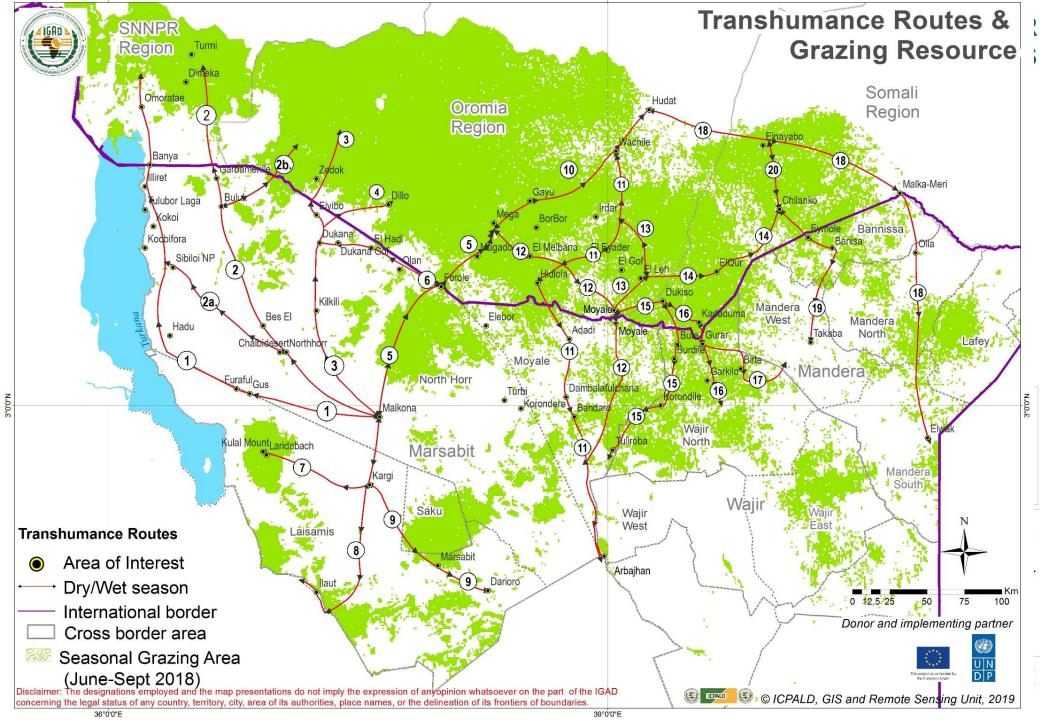
Crossborder meetings

> Gallery walks

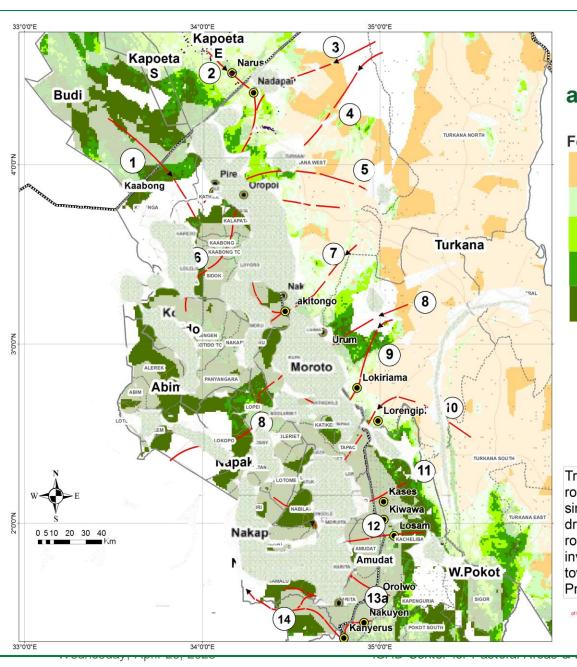
04

Finalization of the draft products

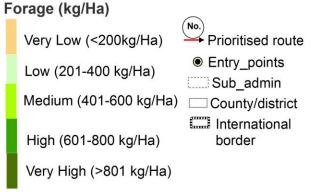
Harmonization & validation



## WATER ACCESIBILITY AS A FACTOR



# Dry season rangeland conditions: June-Aug 2019 adjusted to accesibility index



Slope(%)	Distance(km)	Preference level	Reduction on grazing capacity (%)
0-10	0-10	1	0
11-30	11-15	2	30
31-60	16-20	3	60
>60	>20	4	100

Transhumance routes are based along predefined routes through which pastoral communities have long since used in search of water and pasture during the dry season. These earmarked prioritized cross border routes are ment to serve as possible conduits of investments for purposes of corridor development towards the realization of the IGAD Transhumance Protocol

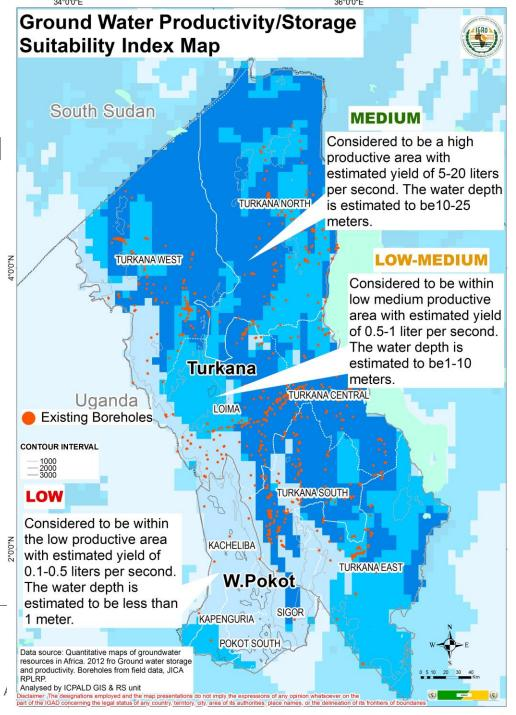
Disclaimer. The designations employed and the map presentations do not imply the expressions of any opinion whatsoever on the part of the IGAD concerning the legal status of any country, territory and the submittee, place names, or the delineation of its frontiers of boundard in the part of the IGAD.



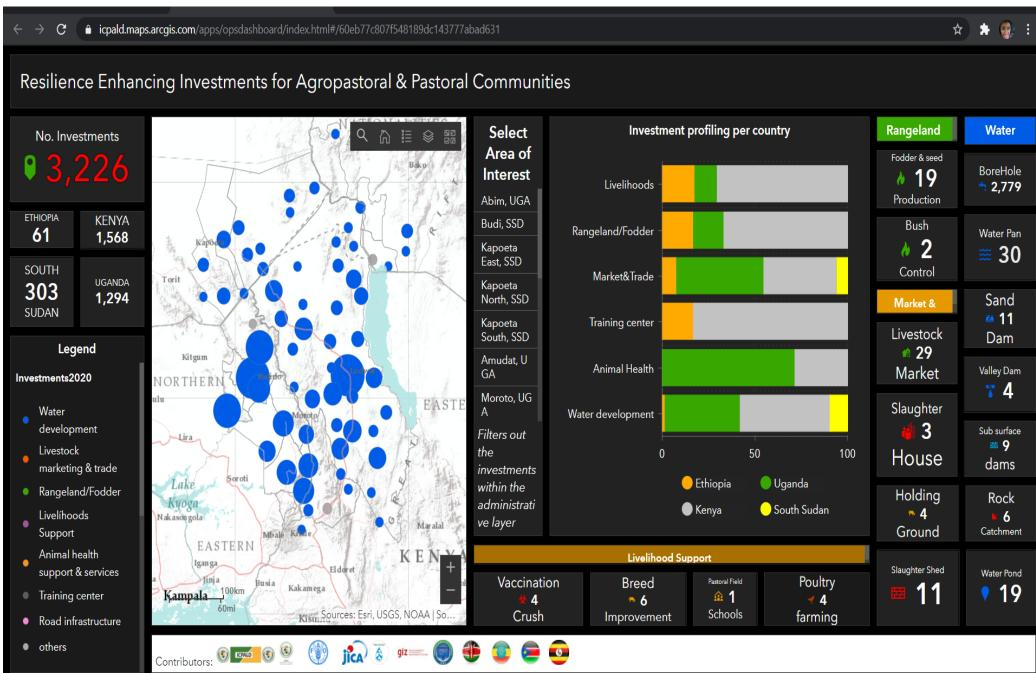


# ROLE IN CORRIDOR DEVELOPMENT

- Address issue of supply/demand
  - Targeted investment
  - Early warning for early action
    - Rangeland early warning and forecasting system-2021
    - Downscaled climate data-2021.
  - Conflict early warning
     Coordinated programming.



#### REMOTE FIELD DATA COLLECTION USING MOBILE GIS APPS











#### **CONTACT DETAILS**



Japheth.kasimbu@igad.int

#### DATA ACCESS



https://icpald.org/ https://eahazardswatch.icpac.net/



http://geonode.igad.int/ http://geoportal.icpac.net/



#### SOCIAL MEDIA PLATFORMS







